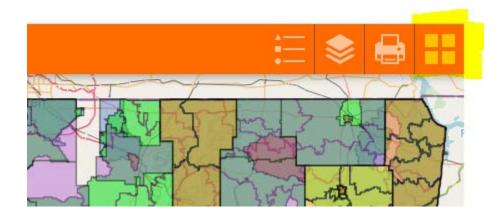
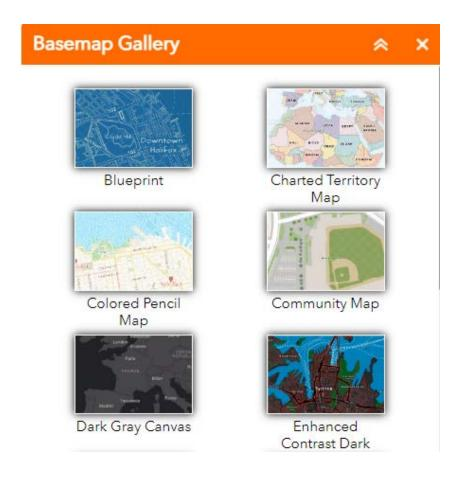
Mississippi Home Corporation Mississippi Housing Tax Credit Point Layers User Notes - 2024

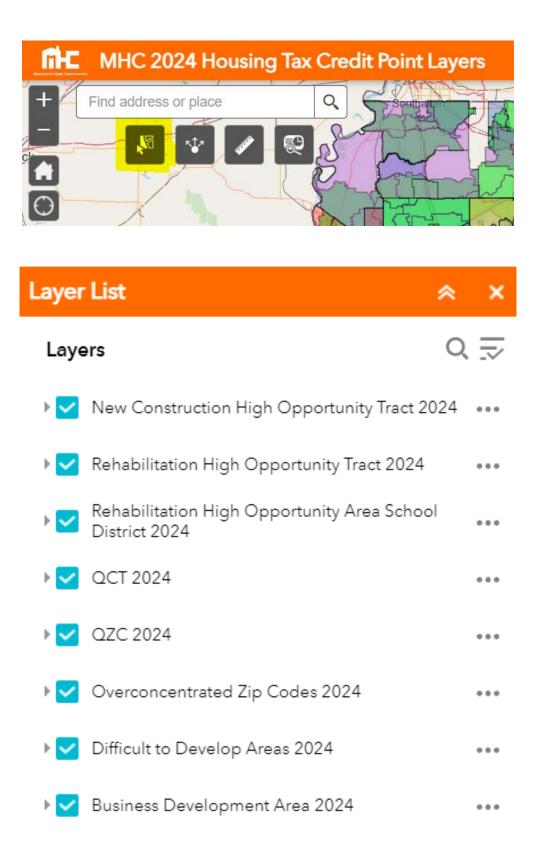
Using the Map Tool

1. <u>Change the style of the base map from the right corner icon highlighted below</u>

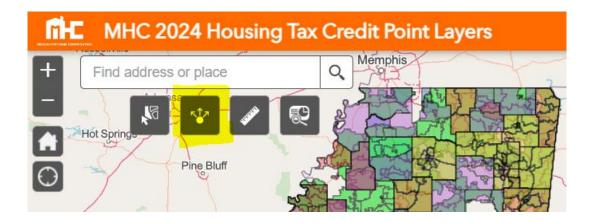




2. Export data to csv from one or more layers from the left corner icon highlighted below

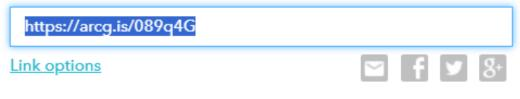


3. <u>Share the map application from the left corner icon highlighted below</u>

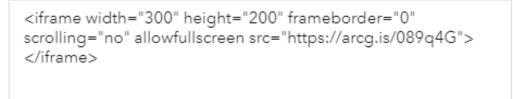




Share a link to this app



Embed this app in a website



Embed options

4. <u>Measure distance or area from the left corner icon highlighted below</u>



Meas	Measurement				
	€ → 101010				
				Measurement Result	



5. <u>Report layers active for a given location from the left corner icon highlighted below</u>



6. Display Legend or Layers (use this to turn layers on or off)

